

### **Forward Looking Statements**

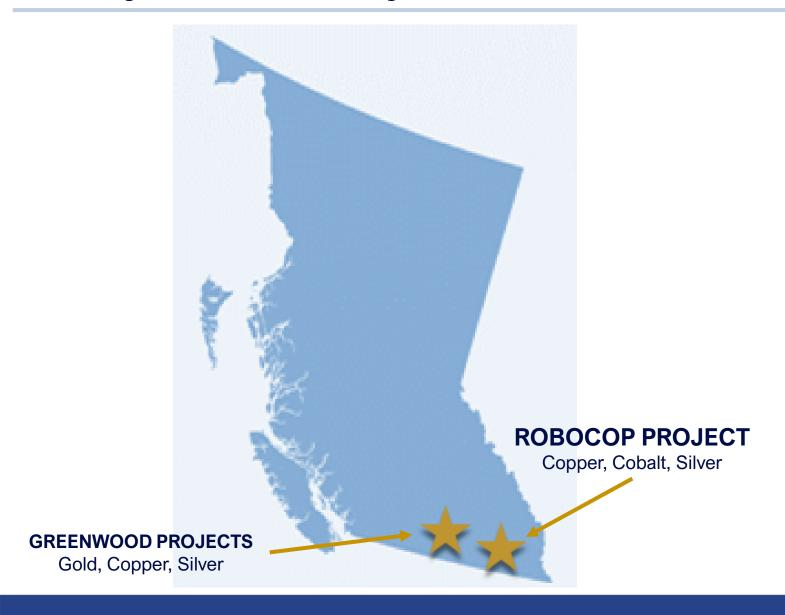


- This presentation contains certain "forward-looking statements". Such forward-looking statements include, without limitation:
  - estimates of future capital expenditures;
  - estimates of resources and statements regarding future exploration results, timing and amount of estimated future exploration
  - success of exploration, development and production activities.
  - expenditures; permitting; and requirements for additional capital and access to data.
- Where the Company expresses or implies an expectation or belief as to future events or results, such expectation or belief is expressed in good faith and believed to have a reasonable basis. However, forward-looking statements are subject to risks, uncertainties and other factors, which could cause actual results to differ materially from future results expressed, projected or implied by such forward looking statements. Such risks include, but are not limited to metals price volatility, currency fluctuations, increased production costs and variances in ore grade or recovery rates from those assumed in mining plans, as well as political and operational risks in the countries and states in which we operate or sell product to, and governmental regulation and judicial outcomes.
- The Company does not undertake any obligation to release publicly any revisions to any "forward looking statement" to reflect events or circumstances after the date of this presentation, or to reflect the occurrence of unanticipated events, except as may be required under applicable securities laws. The following presentation does not constitute an offer to sell or solicitation of an offer to buy any securities of Grizzly Discoveries Inc.
- In addition, certain information provided in this presentation has been taken from 3rd party sources and 3rd party reports and/or presentations and has not been independently verified by the company. Readers are cautioned not to place undue reliance on such information.

TSXV: GZD | OTCQB: GZDIF | FWB: G6H

#### **Grizzly Canadian Projects**





Precious Metal & Battery Metal properties Covering 170,000 acres

Focus Greenwood Project, Motherlode & Dayton Cu-Co-Au-Ag, Midway Ag-Au, Imperial Ag-Au, Sappho Cu-Au-Ag-PGEs, Copper Mt Cu-Au; Robocop Cu-Co-Ag

Active exploration programs in 2022 including drilling & groundwork; ~\$1+ million expended

Proven, prolific and historic mining jurisdiction

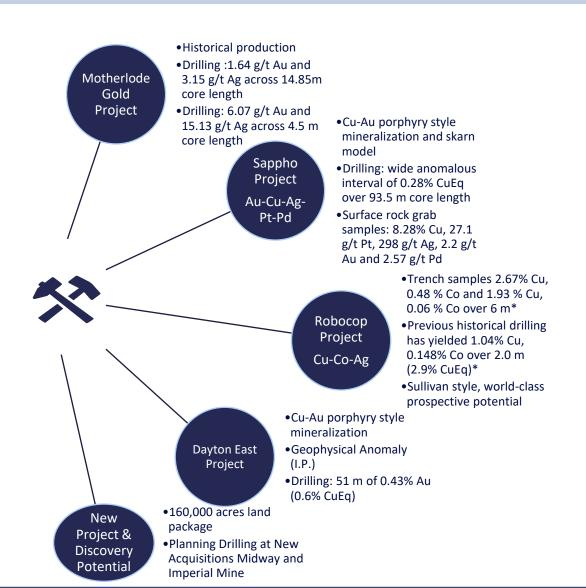
Full road access with logistical advantages

First Nations – Supportive & Active Partner

Planning for Aggressive Exploration Program in 2023 - \$1.5 to \$2.0 Million

#### Portfolio of Projects for Exploration and Joint Venture









#### **Greenwood Properties – Precious & Base (Battery) Metals**



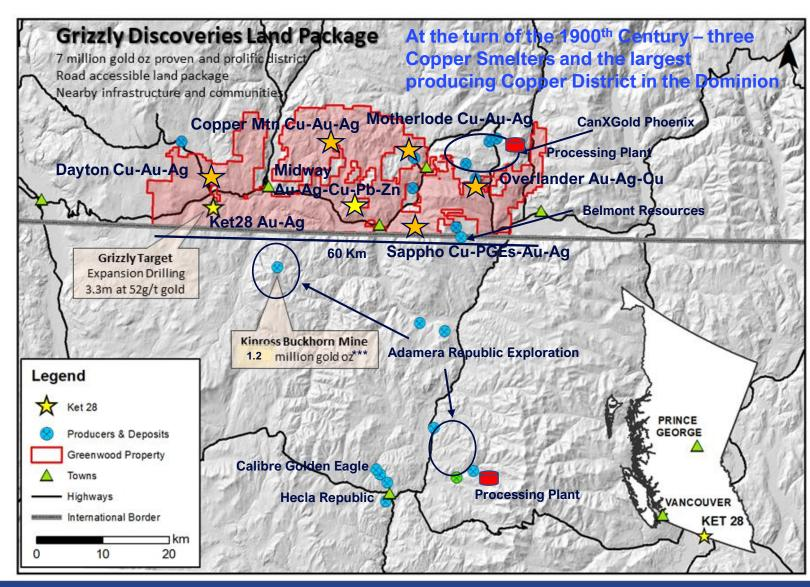
>160,000 acres ~60 km x ~27 km Contiguous land package

Gold – Silver - Copper producing jurisdiction along Canada-USA border

The District collectively produced more than 7 million gold ounces\*

13 km from Kinross's 1.2 million oz\*\*\* Buckhorn Gold Mine (1.2m oz Au produced, avg grade 13 g/t)

50km from Calibre's Golden Eagle Project with 2M+ oz gold resource\*\*



<sup>\*</sup>Source: M. Dufresne, A. Banas, K. Salter. "Assessment Report for the Robocop Property, South-Eastern British Columbia," APEX Geoscience Ltd. Edmonton, AB, Tech. Rep. March. 2013.

<sup>\*\*</sup>Source: E. Chapman, T. Seal, "Golden Eagle Project, Washington State, USA", Snowden Group, Tech. Rep. July, 2009
\*\*\*Source: Kinross Gold production of gold from 2008 – 2017, Kinross Annual Reports

# **Deposit Types & Conceptual Targets (Battery & Precious Metals)**



- **Cu-Au-Ag or Au-Ag Skarns** Intermediate to large tonnage targets, low grades to high grades ie Phoenix 27 Mt @ 1% Cu & 1 g/t Au (a \$4.0 billion dollar target) and Motherlode 4.2 Mt @ 0.82% Cu, 1.27 g/t Au & 5 g/t Ag (a \$0.5 to 1.0 billion target); GZD targeting Motherlode and Motherlode North
- **Epithermal Au-Ag Veins** High grade, small to intermediate tonnage targets ie Knob Hill (2 million oz Au @ 20 g/t, Golden Promise 500,000 oz Au @ 24 g/t, Kettle River, Emmanuel Creek, K2; also low grade bulk tonnage ie Golden Eagle 33 Mt @ 2 g/t Au (\$2.5 billion dollar target) Golden Crown Greenwood
- Au-Cu-Ag Sulphide Bodies Rossland type (mesothermal) veins/bodies (VMS? bodies) high grade small tonnage Lamefoot, Wild Rose,

Lexington, Sylvestor K

■ Cu-Au-Ag + PGE's in Mesozoic Alkalic Porphyry's – low grade and very large bulk tonnage targets – GZD targeting Dayton & Sappho; Dayton DDH returned 0.4% CuEq\*\* over 51 m and a Sappho DDH returned 0.38% CuEq\*\* over 63.5 m both near surface intersections

\*Production report from BCMEMPR Minfile Report;
The past production has not been verified by the Company

\*\* Cu Eq calculated using \$1800/oz Au, \$25/oz Ag and
\$4.50/lb Cu, \$1000/oz Pt, \$1800/oz Pd

Phoenix Pit: Historic Production\* of 1+ million oz Au, 6 million oz Ag and 520 million lbs of Cu

At today's metal prices this would be the equivalent of \$4.0 billion dollars worth of total production

#### **Greenwood Claim Groups**

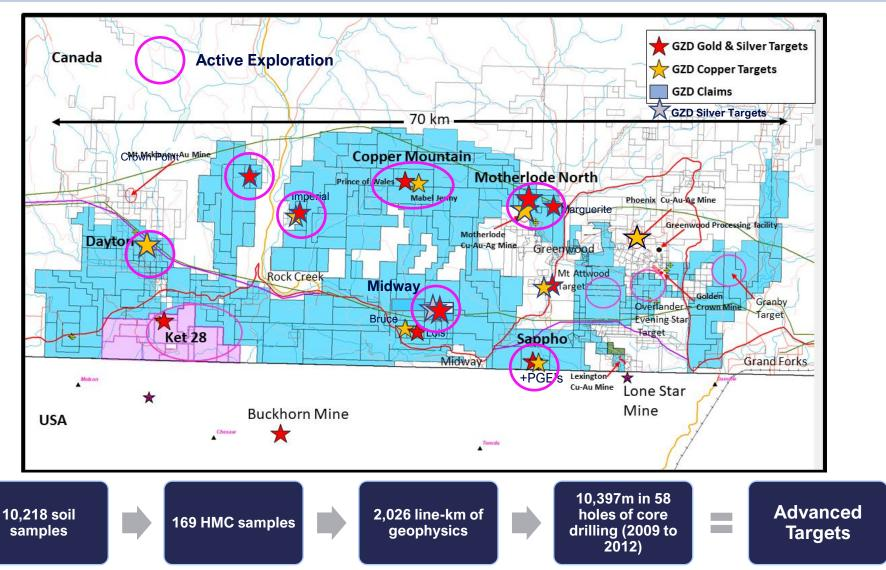


# **Grizzly 2021 - 2022 Exploration**

- Restarted Exploration on all fronts
- Additional 2,000 Soil Samples
- Additional 1,000 Rock Samples
- Additional 200 In-km of Ground Geophysics - Magnetic and EM Loupe Surveys
- Total 15 Core Holes and 3,100 m
- Results Received now for 4
   Dayton core holes, and the 11
   Motherlode drill holes.
- Results Received for all Rock and Soil Samples

2,673 rock

samples

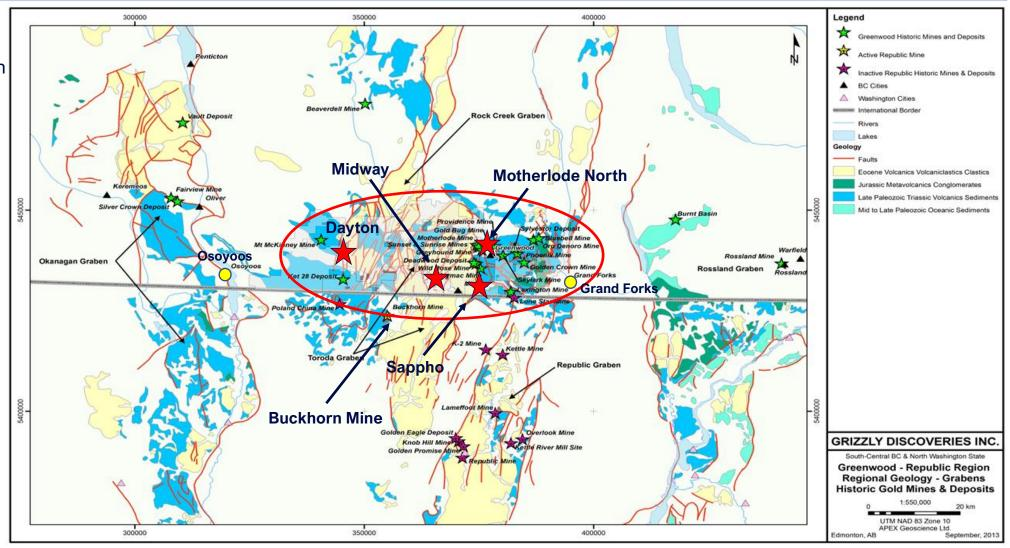


#### Paleozoic Grabens - Good Setting for Skarn, Porphyry's & Epithermal Systems



- Fault bounded Tertiary grabens bordered by high grade metamorphic terranes
- Cored by West edge NA Paleozoic to Triassic volcanics (basalt) & sediments (in blues)
- intruded by 4 ages of intrusives; Triassic, Jurassic, Cretaceous and Tertiary - overlain & cut by Tertiary volcanics (in vellow)

Motherlode North – East Side of the Toroda Graben



**Maybe More Accurately Tertiary Grabens with Exposed Core Paleozoic – Triassic Rocks** 

#### **Motherlode/Motherlode North – Historical Exploration**



- Motherlode was first staked and explored in 1891, with commercial production commencing in 1901
- The mine and smelter closed in 1919 due to decreasing ore grades
- Woodgreen Copper Mines Ltd. put the Motherlode Mine back in production in 1956 as an open pit operation, and operated the mine until 1962, at which time it was permanently closed
- Since the closure, Cumberland Mining, International Corona, Homestake and Veris Gold have all explored the property to various degrees but with nothing substantial since the 1990's
- Grizzly Motherlode drilling produced:
  - 1.64 g/t Au & 3.15 g/t Ag across 14.85 m core length in hole 11ML05
  - 6.07 g/t Au & 15.13 g/t Ag across 4.5 m core length in hole 11M03 Including a higher-grade zone of 17.15 g/t Au & 41.7 g/t Ag across 1.5 m
- The Motherlode North target warrants follow-up drilling
- Potential for a deeper target zone, below current drill intercepts

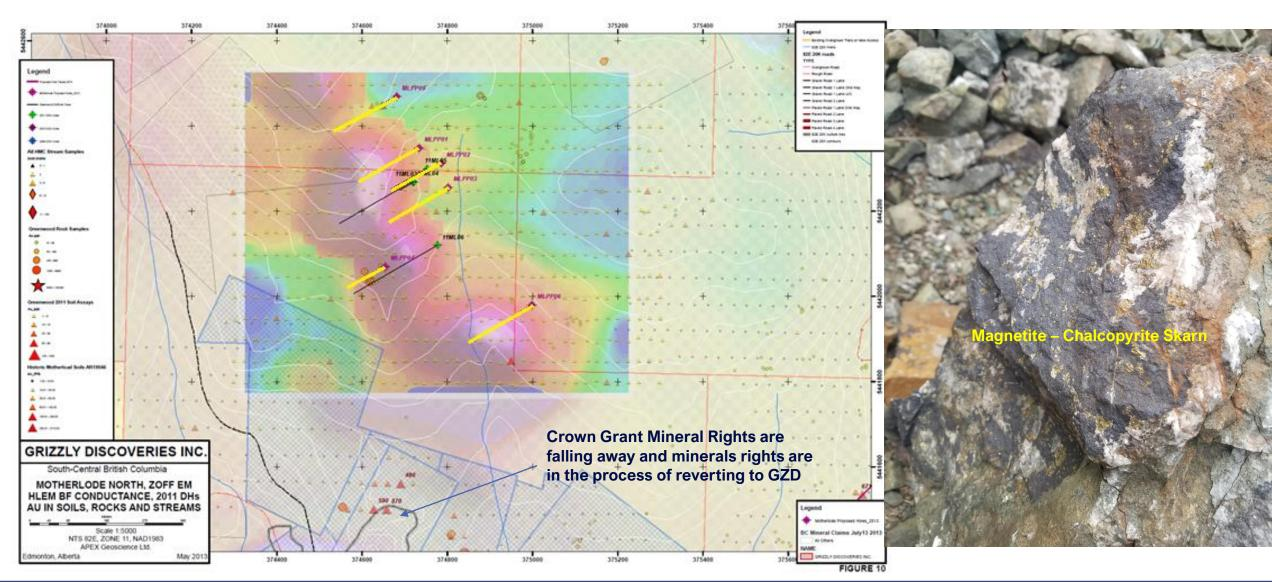
Motherioac			
4.7 Million Tons	Gold	Silver	Copper
Metal Production	173,000 oz	688,000 oz	77 million lbs
Ore Grade	1.27 g/t	5.04 g/t	0.82%

Motherlode Intermittent Production Between 1900 and 1962



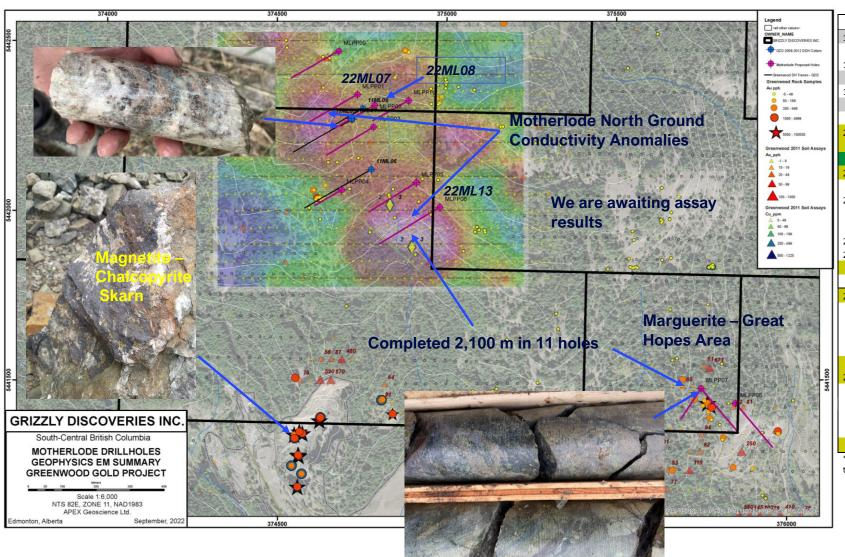
#### **Proposed Motherlode/Motherlode North Drill Program**





#### **Motherlode North & Marguerite 2022 Drill Program**





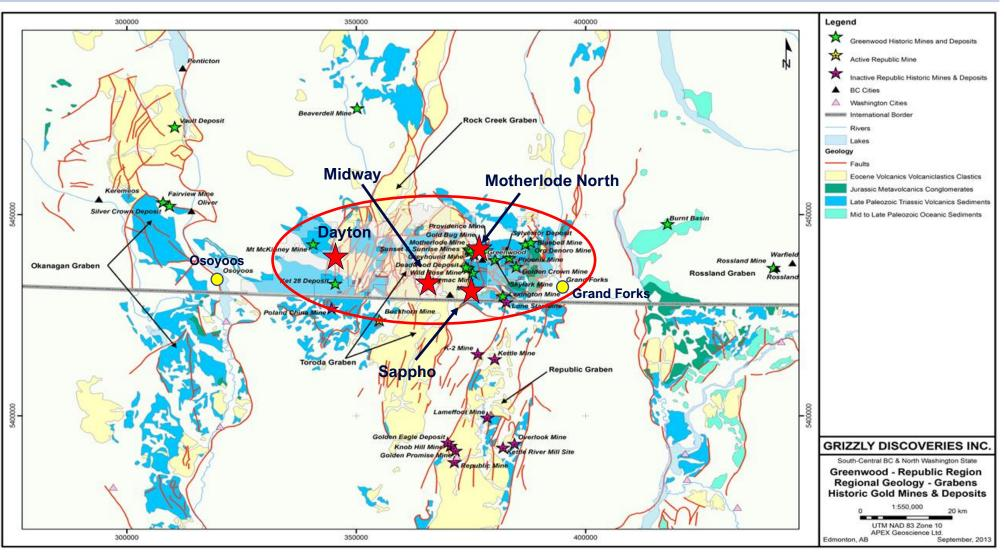
Hole ID	From m	To m	Length m	Au g/t	Ag g/t	Cu%	Pb%	Zn%
11ML03*	7.00	26.00	19.00	1.559	11.12	0.035	0.069	0.303
includes	11.00	15.50	4.50	6.069	15.13	0.028	0.196	0.669
11ML04*	8.95	24.00	15.05	0.473	1.43	0.020	0.010	0.154
includes	8.95	15.00	6.05	0.979	2.53	0.034	0.023	0.296
11ML05*	24.50	53.00	28.50	0.88	1.90	0.010	0.020	0.250
includes	27.50	42.35	14.85	1.643	3.15	0.012	0.035	0.465
includes	39.50	42.35	2.85	4.114	6.88	0.037	0.031	1.036
22ML07	92.00	109.56	17.56	0.415	2.19	0.019		0.080
includes	99.00	104.00	5.00	1.307	3.10	0.034		0.191
includes	103.00	104.00	1.00	5.86	6.30	0.041		0.516
22ML08	38.00	49.09	11.09	0.108	2.43	0.013		0.059
and	52.46	53.00	0.54	2.12	5.20	0.075	0.014	0.957
22ML09	54.53	60.00	5.47		4.67			0.015
and	102.00	123.00	21.00		4.01			0.014
includes	117.00	123.00	6.00		4.83	0.012		0.017
22ML12	47.00	60.00	13.00	0.023	1.10	0.015		0.018
22ML13	11.17	22.00	10.83	0.049	4.44	0.012		0.029
and	73.00	88.00	15.00	0.332	2.63		0.010	0.053
includes	73.00	78.57	5.57	0.58	3.09			0.088
22MR01	5.31	10.63	5.32	0.442	5.61	0.028		
and	34.00	37.10	3.10	0.091	6.21	0.037		
and	97.00	216.00	119.00	Total of 80 of	f 116 samples :	>100 ppm Cu ι	up to 1,600 pp	m Cu
	97.00	216.00	119.00	Total of 49 of	f 116 samples :	>200 ppm Cu ι	up to 1,600 pp	m Cu
includes	166.00	184.75	18.75	0.065	3.34	0.062		
	176.00	184.75	8.75	0.101	3.82	0.090		
22MR02	70.00	79.50	9.50	0.227	4.36	0.037		0.013
includes	76.91	79.50	2.59	0.602	9.11	0.076		
and	123.00	169.00	46.00	0.051	1.59	0.047		
	123.00	169.00	46.00	Total of 41 of	f 45 samples >	100 ppm Cu up	to 1,980 ppm	ı Cu
	123.00	169.00	46.00	Total of 35 of	f 45 samples >	200 ppm Cu up	to 1,980 ppm	ı Cu
includes	129.00	137.00	8.00	0.123	2.06	0.127		
*2011 core	holes with re	sults previou	usly released.	All hole lengt	hs are core le	ngth, true		

<sup>\*2011</sup> core holes with results previously released. All hole lengths are core length, true thickness is unknown at this stage of exploration

#### Tertiary Grabens – Midway Window Through Tertiary Graben Material

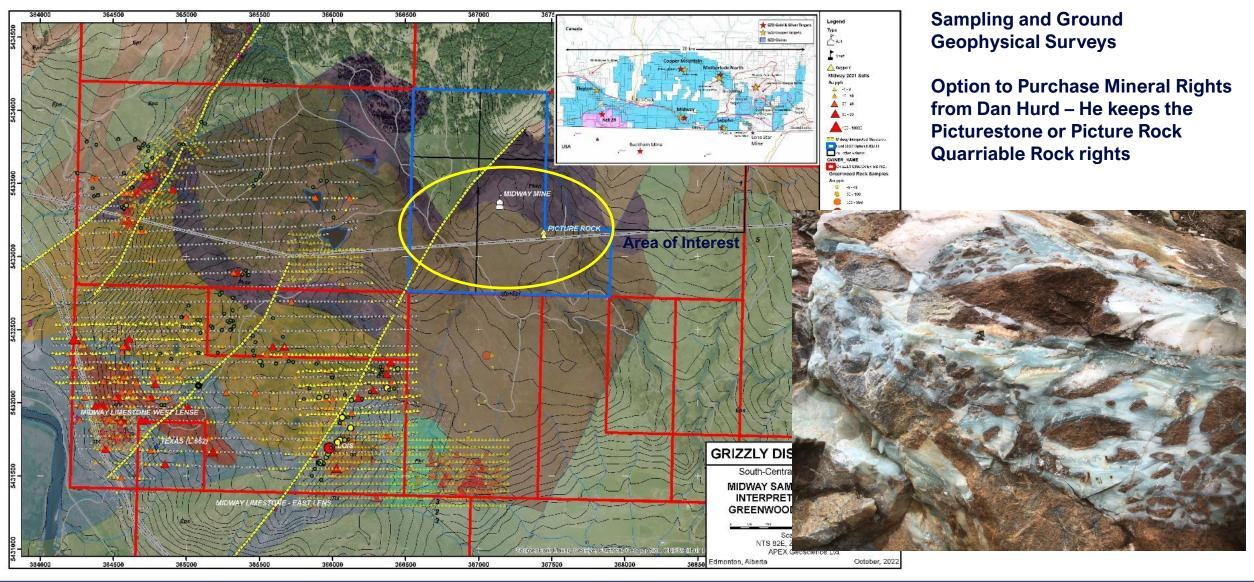


- Fault bounded Tertiary grabens bordered by high grade metamorphic terranes
- Cored by west edge NA Paleozoic to Triassic volcanics (basalt) & sediments (in blues)
- intruded by 4 ages of intrusives; Triassic, Jurassic, Cretaceous and Tertiary - overlain & cut by Tertiary volcanics (in yellow)



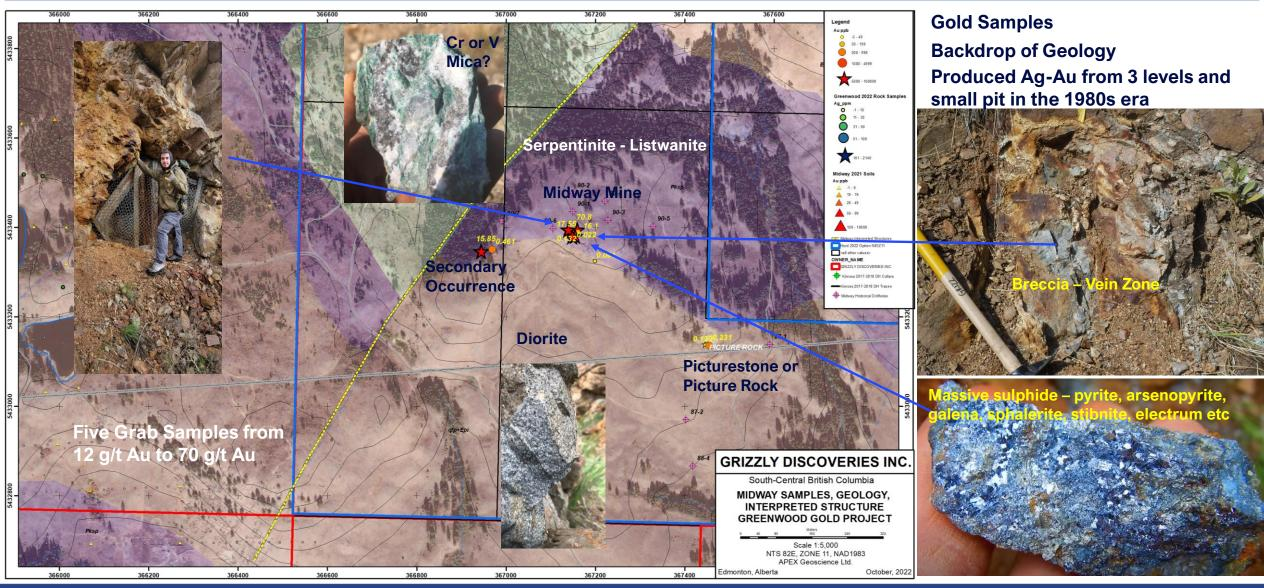
# **Midway Mine – Dan Hurd Option**





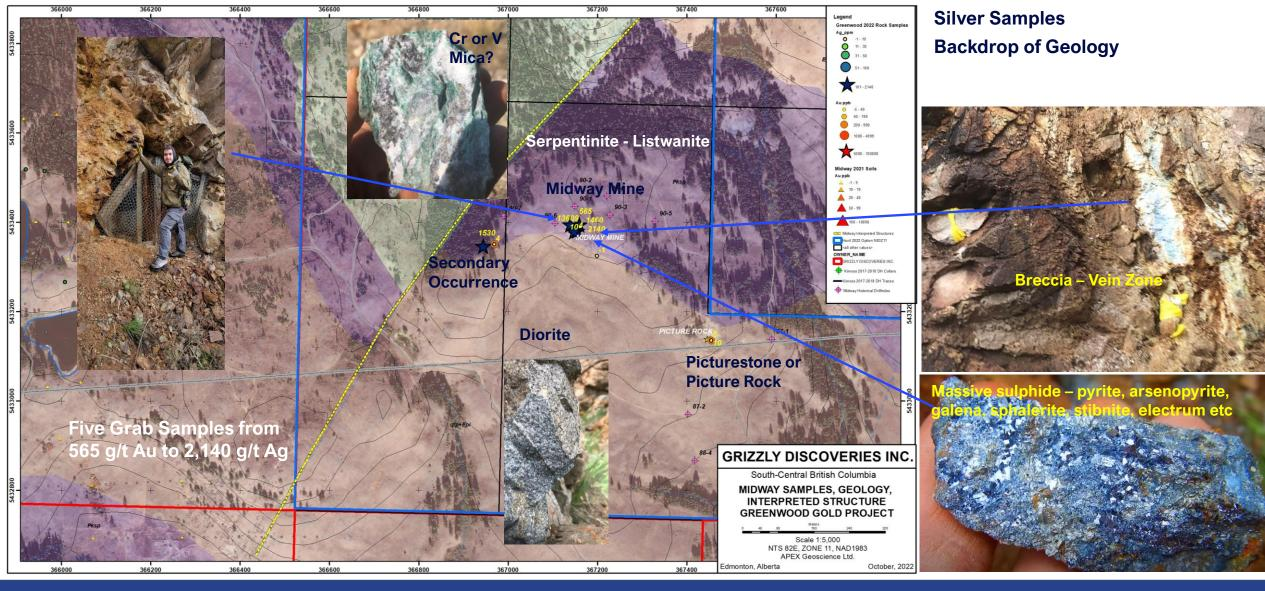
# Midway Mine 2022 Exploration – Dan Hurd Option





# Midway Mine 2022 Exploration – Dan Hurd Option





### Midway Mine 2022 Exploration – Sample Results



Table 1: Selected geochemical highlights for 12 rock grab samples\* collected in the Midway Mine area.

Sample	Target	Au g/T	Au oz/t	Ag g/T	Ag oz/t	As ppm	Cu ppm	Pb ppm	Sb ppm	Zn ppm
22SLP001	Midway Mine	0.185	0.005	8.6	0.3	740	11	146	10	395
22SLP002	Midway Mine	12.05	0.351	2,140.0	62.4	>10,000	1470	41,400	1,870	33,300
22SLP003	Midway Mine	0.132	0.004	9.7	0.3	66	9	121	13	127
22SLP004	Midway Mine	0.022	0.001	3.9	0.1	51	24	41	8	1,925
22SLP005	Midway Mine	16.1	0.470	1,460.0	42.6	>10,000	345	11,100	1,095	2,290
22SLP006	Midway Mine	70.8	2.065	565.0	16.5	9970	202	62,500	404	1,610
22SLP007	Midway Mine	17.55	0.512	1,360.0	39.7	>10,000	993	41,700	1,155	43,400
22SLP008	Picturestone	0.123	0.004	10.0	0.3	458	17	141	113	130
22SLP009	Picturestone	0.231	0.007	4.7	0.1	268	4	221	51	53
22SLP011	Midway West Ridge	15.85	0.462	1,530.0	44.6	>10,000	591	10,550	932	19,900
22SLP012	Midway West Ridge	0.461	0.013	4.4	0.1	510	4	32	55	59
22SLP013	Midway East Ridge	0.001	0.000	- 0.5	0.0	38	3	7	14	30

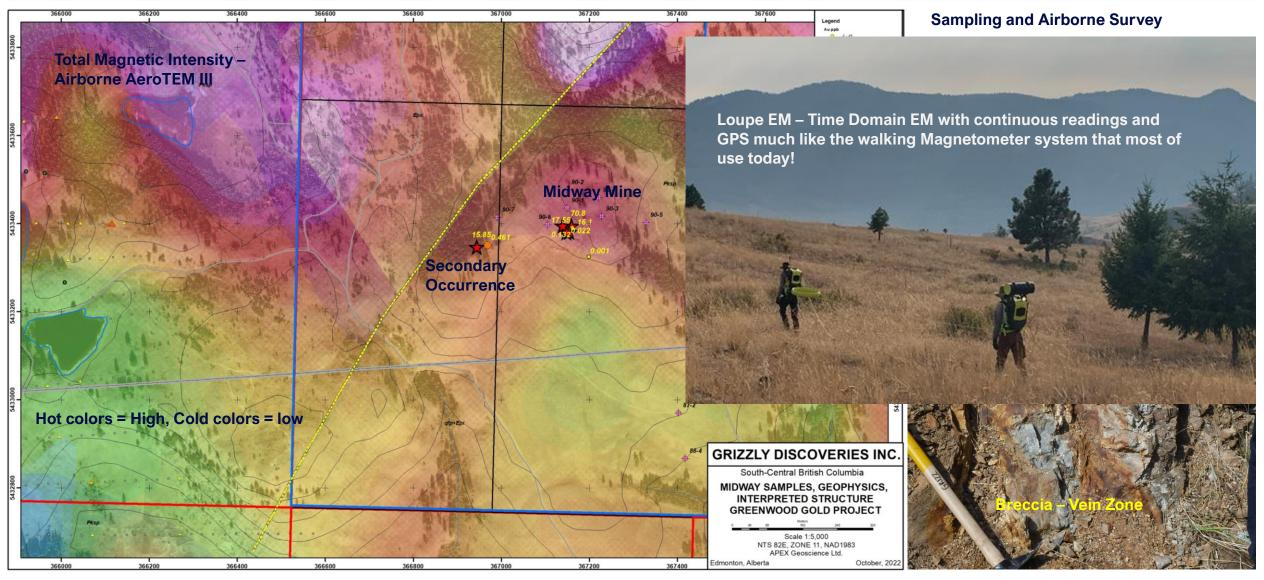
<sup>\*</sup>Selective rock grab samples are illustrative of the tenor of mineralization for the material collected but may or may not be characteristic of the overall mineralization of the deposit as they are selective in nature..

Assay Highlights – more sampling has been conducted

Massive sulphide – pyrite, arsenopyrite, galena, sphalerite, stibnite, electrum etc in multiple vein/fault breccia zones and structures


#### Midway Mine 2022 – Airborne & Ground Geophysics





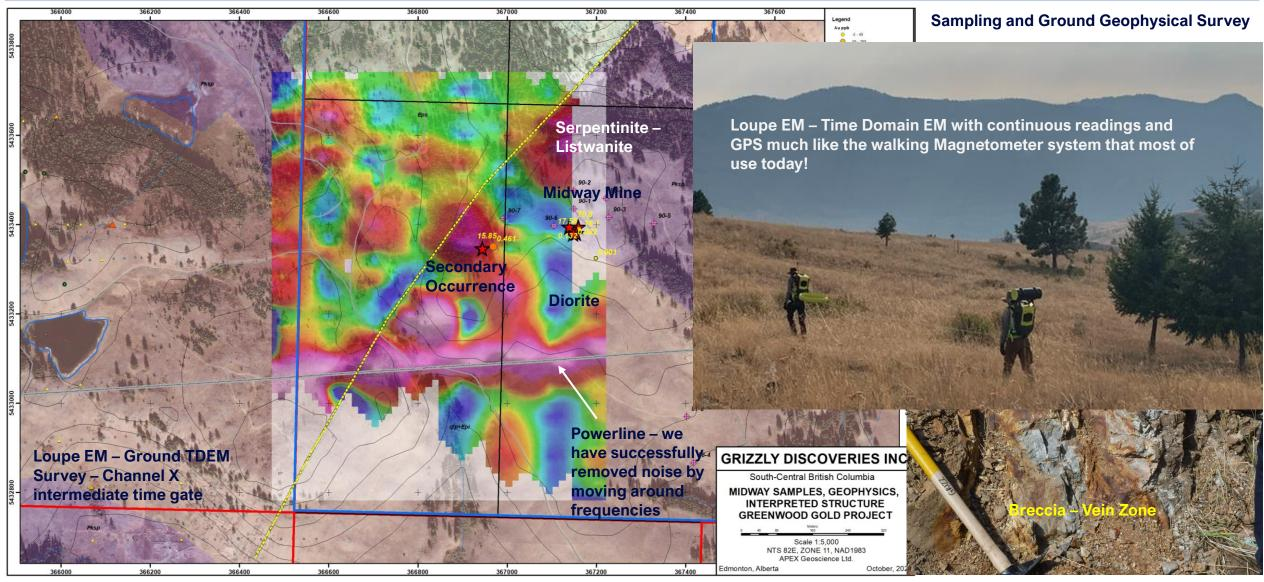
### Midway Mine 2022 – Ground Geophysics





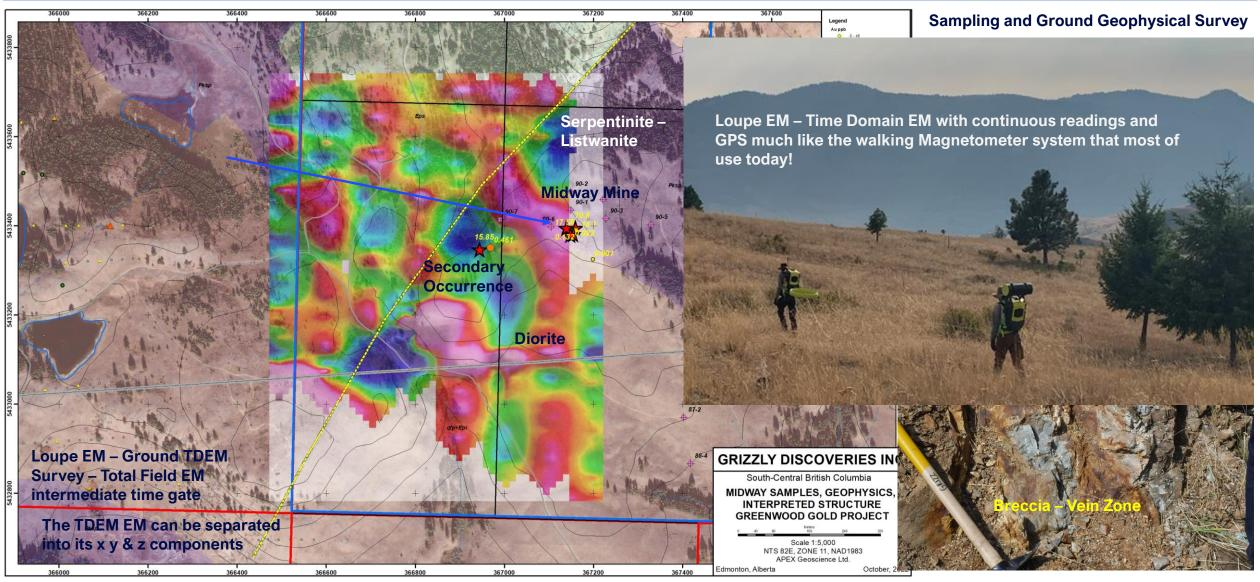
### Midway Mine 2022 – Ground Geophysics





#### Midway Mine 2022 – Ground Geophysics

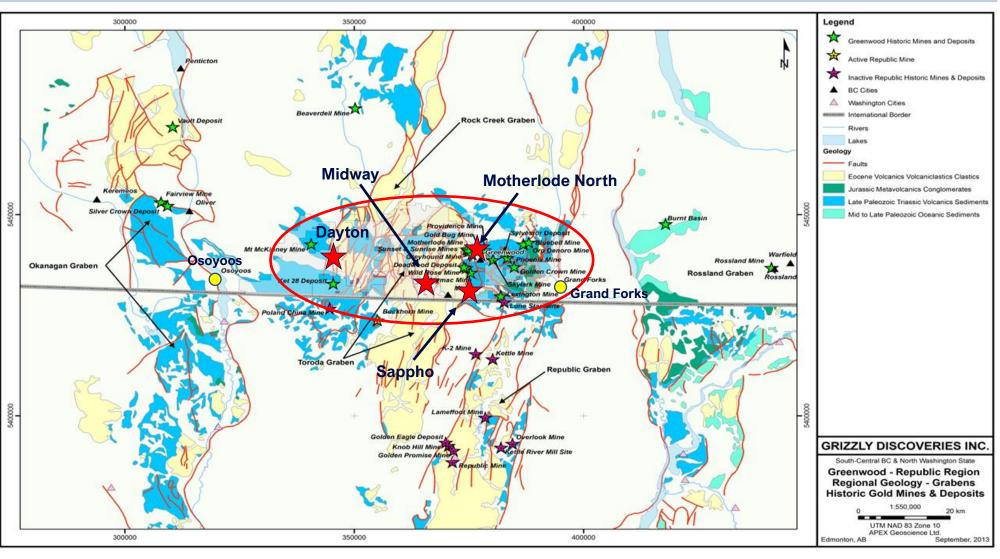




#### Tertiary Grabens – Dayton Target – West Edge of Rock Creek Graben

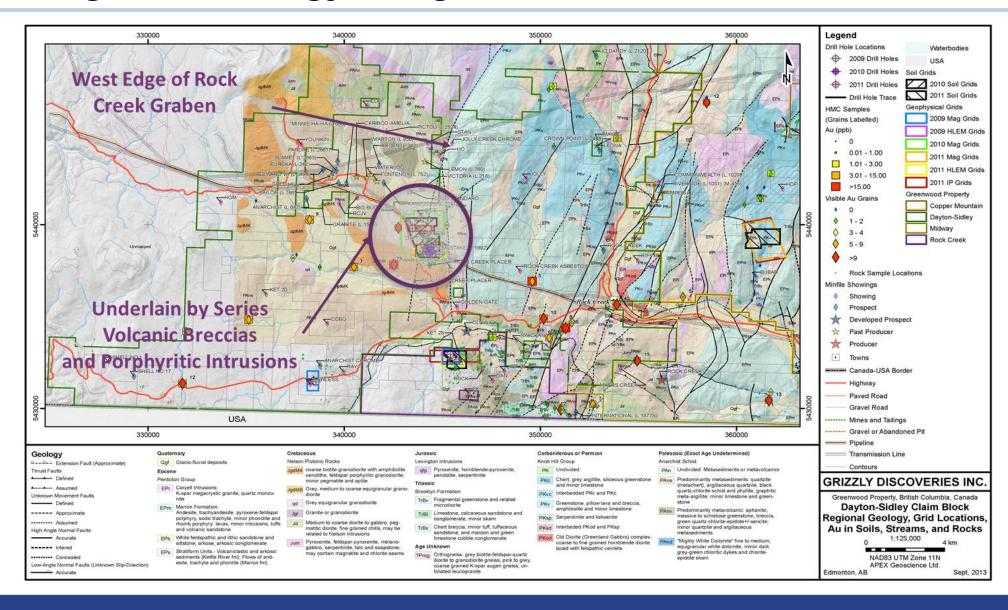


- Fault bounded Tertiary grabens bordered by high grade metamorphic terranes
- Cored by west edge NA Paleozoic to Triassic volcanics (basalt) & sediments (in blues)
- intruded by 4 ages of intrusives; Triassic, Jurassic, Cretaceous and Tertiary - overlain & cut by Tertiary volcanics (in yellow)



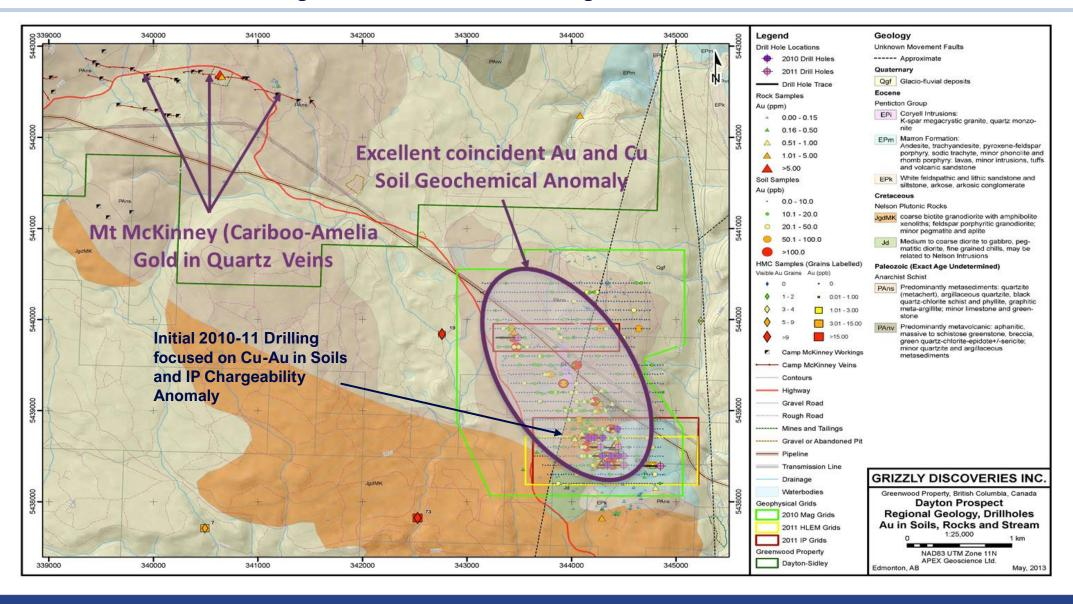
# **Dayton Regional Geology – Edge of Graben**





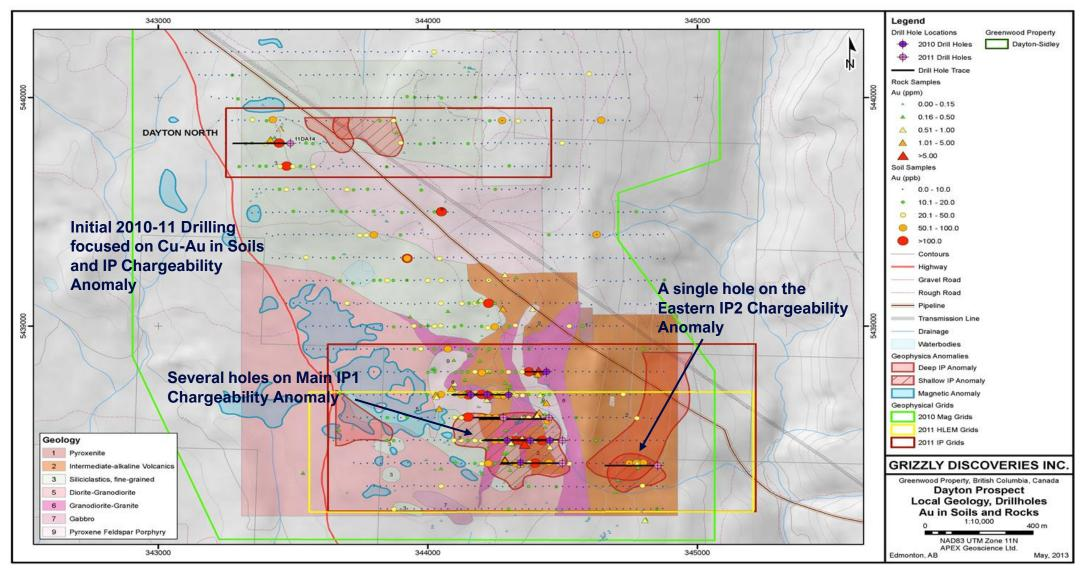
#### **Dayton Geochemistry Cu-Au Anomaly**





### **Dayton Property Geology – Series of Intrusions & Altered Volcs**





#### Dayton Drilling & IP Target to Follow-up Drill Test



Cu in

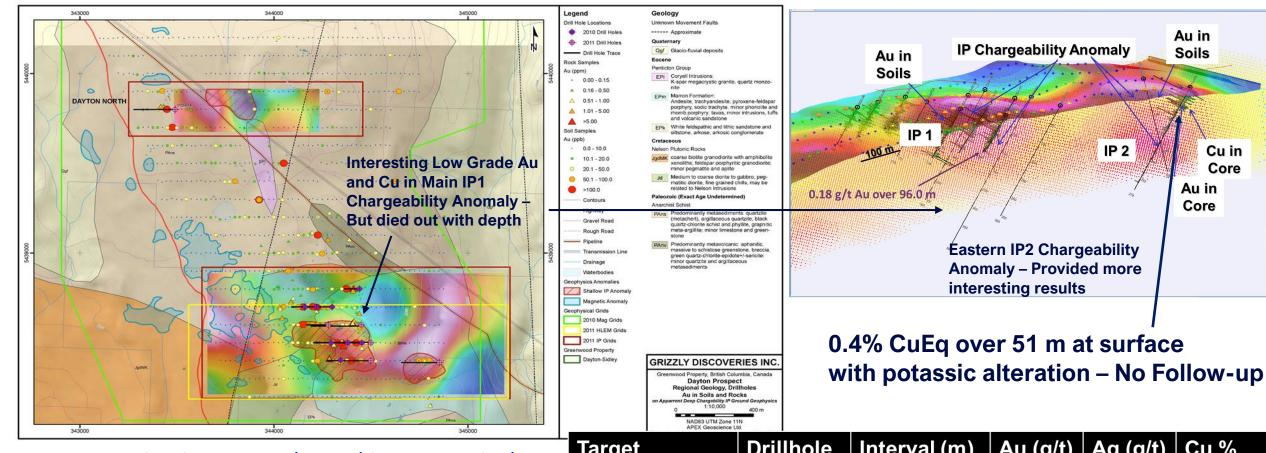
Core

Au in

Core

Au in

Soils

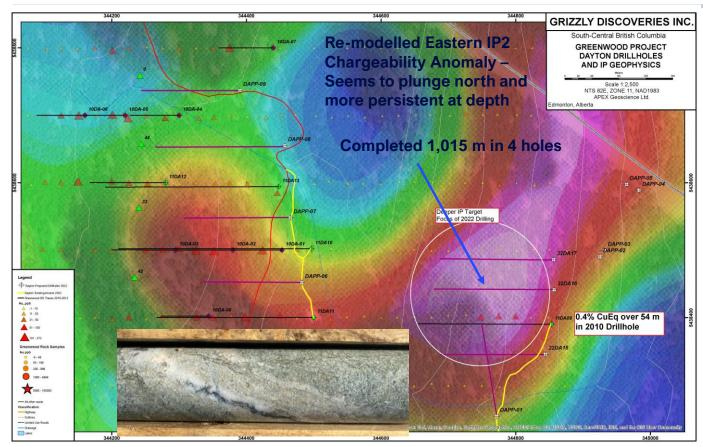


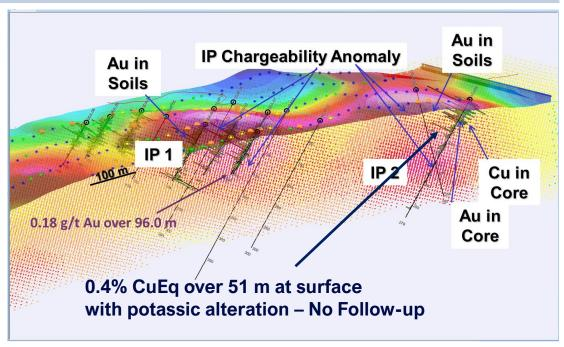
■ Intersection in 11DA09 hosted in a pervasively altered mafic to intermediate volcanic breccia – Au-Cu-Ag are associated with strong potassic alteration

Target	Drillhole	Interval (m)	Au (g/t)	Ag (g/t)	Cu %
Dayton	10DA01	96.0	0.18		0.029
Dayton	10DA02	86.5	0.18		0.055
Dayton	11DA09	51.0	0.43	0.81	0.15

#### **Dayton Drilling 2022**







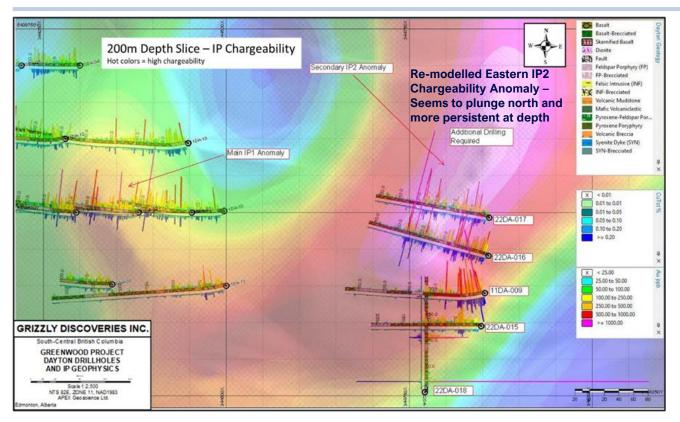
2022 Drilling intersected skarnified and strongly altered volcanics and diorite intrusions, micro-veined zones and substantial sulphides! Particularly the Northernmost two holes.

■ Intersection in 11DA09 hosted in a pervasively altered mafic to intermediate volcanic breccia — Au-Cu-Ag are associated with strong potassic alteration

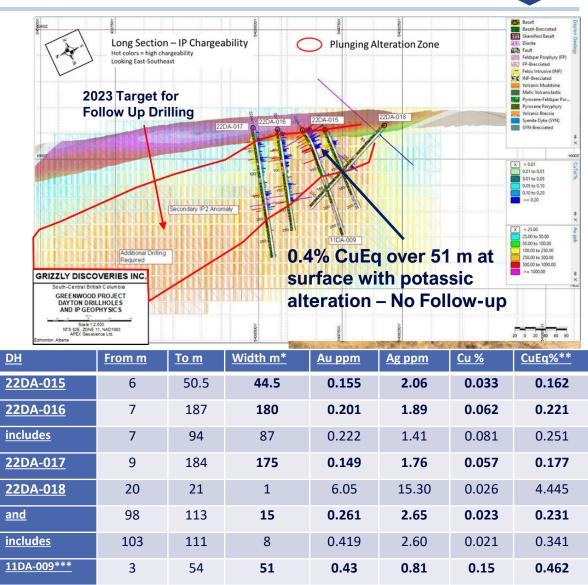
Target	Drillhole	Interval (m)	Au (g/t)	Ag (g/t)	Cu %
Dayton	10DA01	96.0	0.18		0.029
Dayton	10DA02	86.5	0.18		0.055
Dayton	11DA09	51.0	0.43	0.81	0.15

### **Dayton Drilling 2022**





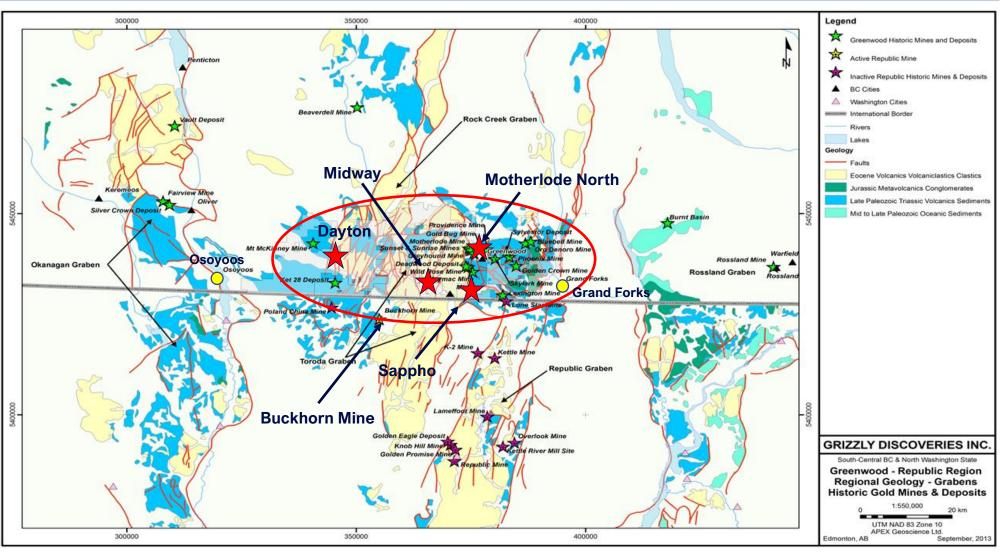
- Intersection in 11DA09 hosted in a pervasively altered mafic to intermediate volcanic breccia – Au-Cu-Ag are associated with strong potassic alteration
- 2022 Drilling intersected skarnified and strongly altered volcanics and diorite intrusions, micro-veined zones and substantial sulphides! Particularly the Northernmost two holes.
- 2023 additional drilling is being planned.



#### **Tertiary Grabens – Sappho Target – East Edge of Toroda Graben**

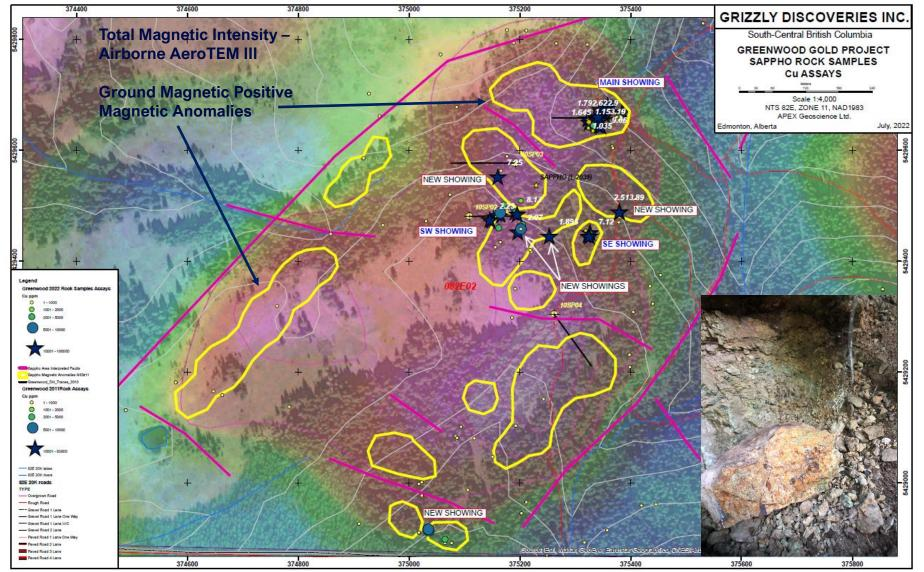


- Fault bounded Tertiary grabens bordered by high grade metamorphic terranes
- Cored by west edge NA Paleozoic to Triassic volcanics (basalt) & sediments (in blues)
- intruded by 4 ages of intrusives; Triassic, Jurassic, Cretaceous and Tertiary - overlain & cut by Tertiary volcanics (in yellow)



#### Sappho Target 2022 – Sampling and Ground Geophysics

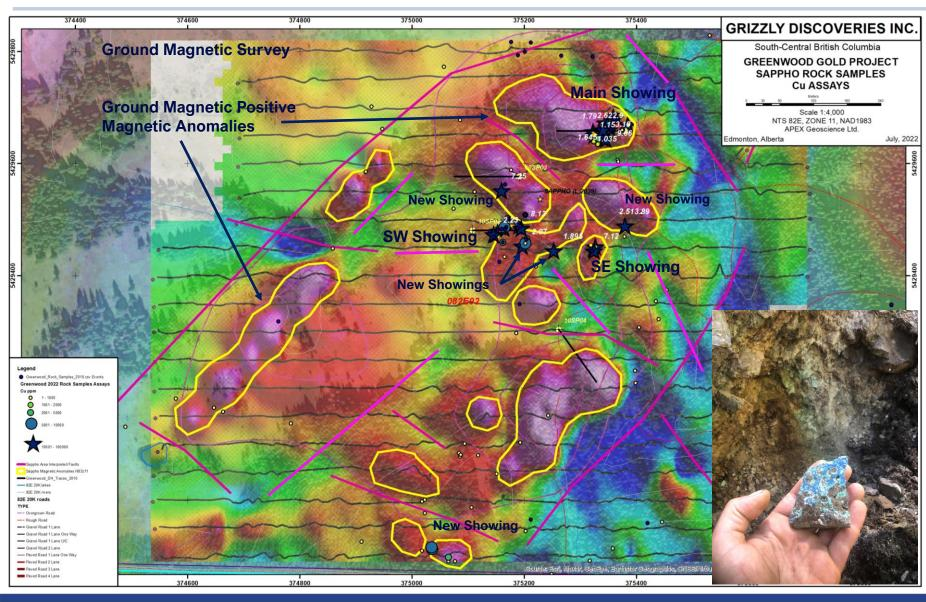




- Setting is the East Contact of the Toroda Graben with numerous pyroxenitemonzonite-diorite (older) and younger QFP-diorite (Tertiary) intrusions into intermediate-mafic volcanics
- Five (5) new sulphide showings with 4 of 5 yielding >1% Cu values in grab samples
- The 5<sup>th</sup> new showing near the US border with multiple grab samples just under 1% Cu
- One of the new showings yielding up to 7.25% Cu – a grab from the Main Showing yielded 9.06% Cu
- A total of 141 samples, mostly grabs, collected in 2022, with 26 samples >1,000 ppm Cu and 17 samples >1% Cu. Many with anomalous Au, Ag, Pt and Pd as well
- Historical drilling with skarn, sulphidic diorite & volcanics with significant intersections of Cu, Au, Ag, Pt and Pd – Only 4 holes drilled to date
- 2022 work significant prospecting sampling and ground magnetics
- Planning a trial with the new Loupe EM system

# Sappho Target 2022 – Sampling and Ground Geophysics



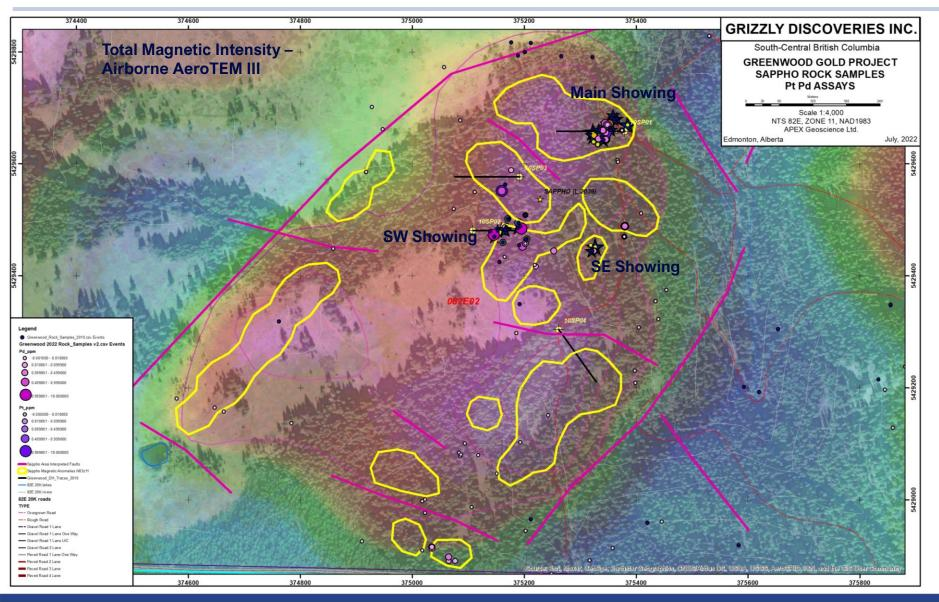


- Ground Magnetic Survey helps delineate likely faults and perhaps individual intrusive centers
- Certainly provides a better picture of the local fault architecture
- A test Loupe EM survey is planned for the Sappho Target area



### Sappho Target 2022 – Sampling and Ground Geophysics





- PGEs and historical work
- 2022 Exploration A total of 17 samples with > 100 ppb Pt and with > 100 ppb Pd
- A total of 11 samples with > 500 ppb Pt and > 500 ppb Pd
- Maximum assays results for 2022 of up 4.64 g/t (ppm) Pt and 2.28 g/t Pd
- Historical 2009-2010 sample results have yielded up to 27.1 g/t Pt and 2.51 in rock grab samples
- Historical (2010) drilling up to 3.82 g/t Au, 199 g/t Ag, and in separate samples 1.83 g/t Pt and 2.09 g/t Pd across 1 m in core samples – these results all associated with >1% Cu in those samples. Best results in hole 3 – a blind hole targeting magnetic anomaly
- Graham Nixon's work showed these highly anomalous results to be associated with Jurassic Alkaline Intrusive Complex hos rocks
- Historical Production at Sappho is listed as 102 tonnes between 1916 and 1918 yielding 5.6% Cu and 61.7 g/t Ag, with significant Pt (Nixon and Archibald (2001).

# **Grizzly Greenwood Drilling Highlights**



`Target	Drillhole	Interval (m)	Gold (g/t)	Silver (g/t)	Copper%	Copper *Eq%
Ket 28	KT-1	6.1	8.91			
Ket 28	94RM1-2C	3.35	52.18			
Ket 28	9KT01	11.0	2.77	2.38		
Ket 28	9KT02	2.0	11.9	3.2		
Copper Mountain	10CM07	30.0	1.0	4.65	0.03	
includes	10CM07	5.0	4.31	10.14	0.06	
Copper Mountain	10CM11	7.0	1.1	2.12	0.08	
Dayton	10DA02	86.5	0.18		0.055	
Dayton	11DA09	51.0	0.43	0.81	0.15	0.4
Motherlode	11ML03	19.0	1.56	11.12	0.07	
includes	11ML03	4.5	6.07	15.13	0.03	
Motherlode	11ML05	14.85	1.64	3.15	0.01	
includes	11ML05	1.5	6.79	11.10	0.05	
Sappho	10SP03	<mark>63.5</mark>	<mark>0.22</mark>	<mark>6.57</mark>	<mark>0.124</mark>	<mark>0.38</mark>

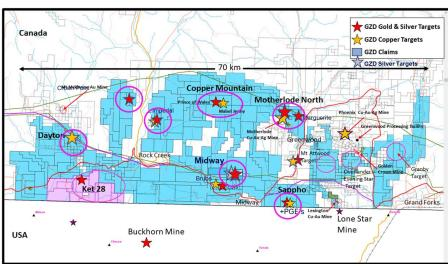
#### 2022 Advancement - Midway Acquisition & Other Exploration



#### **Other Targets Greenwood Exploration 2022**

- During the 2022 Exploration Program work including prospecting, rock sampling, soil sampling and ground geophysics has been performed at a number of other targets, some new, to bring them up to potential drill targets
- Includes the new historical Midway Mine, Sappho, Copper Mountain, Overlander, Motherlode area, Ket 28 area, Imperial and Crown Point showings
- Applications for drilling at several of these targets has commenced and will be submitted before EOY
- Additional field work and ground geophysical surveys conducted by GZD and a joint venture partner on the order of \$500,000 for 2022



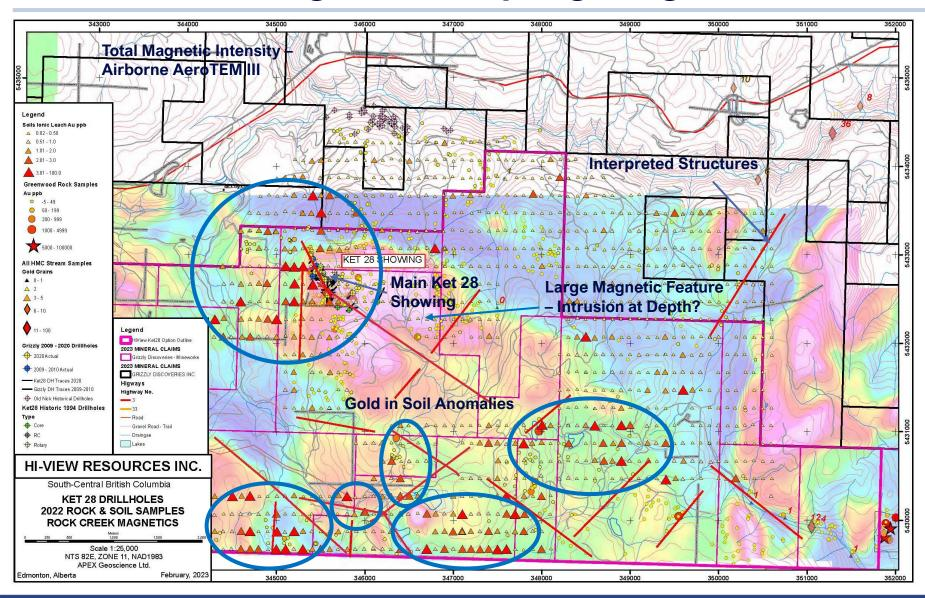






### **Ket 28 - 2022 Regional Sampling Program**



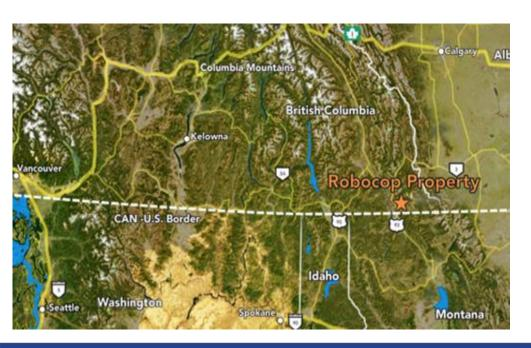


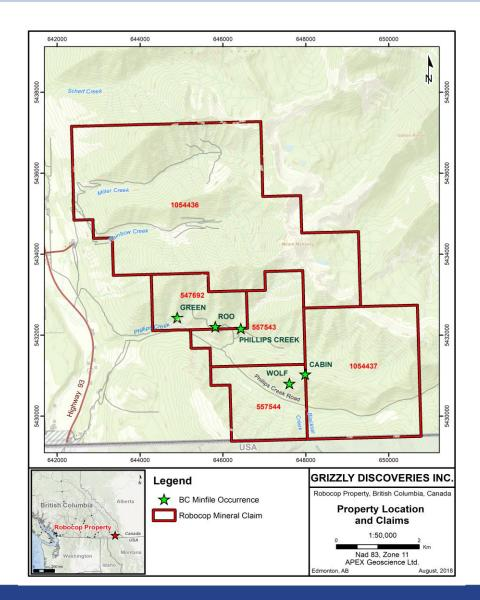
- More than 1,300 soil samples collected and assayed using ionic leach.
- First significant systematic regional sampling program with soil samples collected in a 100 m by 200 m grid pattern and analysed for gold and muli-elements using ionic leach.
- A significant and expanded gold in soil anomaly associated with Ket 28
- A number of new gold in soil anomalies detected to the south-southeast up against the US Border.
- A total of 129 rock grab samples collected across the Ket 28 area with up to 1.5 grams per tonne (g/t) gold (Au) from a sample within the southern anomalous gold in soil area.
- Ket 28 precious metal mineralization is hosted in Late Paleozoic Anarchist volcanic and sedimentary rocks with mineralization consisting of pyrite with minor galena and sphalerite in quartz veins, stockworks and pods associated with north, northeast and northwest trending faults related to the Rock Creek Graben.

# **Robocop Property – Location & Infrastructure**



- Within the Fort Steele Mining District
- 100% owned 9,838 acres of mineral claims (9) Recently Expanded
- Robocop can be worked 270+ days/year
- Project has existing logging roads throughout the property
- 5 km from the highway 93 and power lines Phillipps Creek Hydro Power
- In existing mining region with over a 100-year history East Kootenays

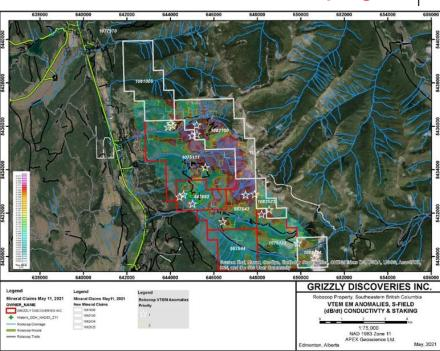


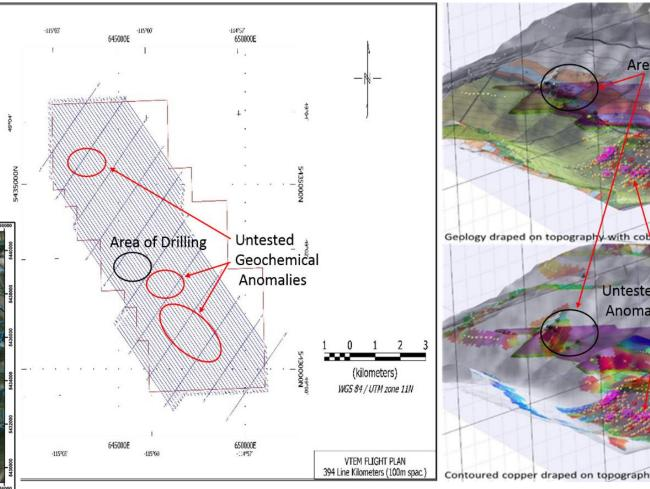


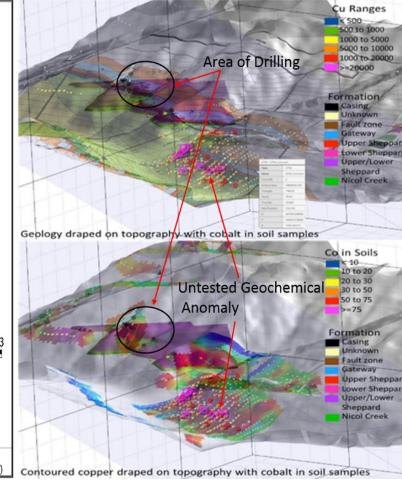
### Robocop Property & Planned 2021-2022-2023 Exploration



- \*Trench samples 2.67% Cu, 0.48% Co and 1.93 % Cu, 0.06 % Co over 6 m
- \*Historical drilling has yielded 1.04% Cu, **0.148% Co** over **2.0 m** (2.9% CuEq)
- 2021Work program included:
  - 1. 400 line km airborne EM survey
  - Soil sampling program
  - 3. 1,000 2,000 m core drill program







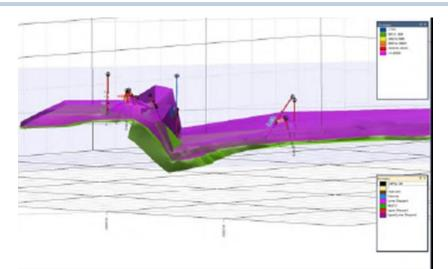
#### The Company is awaiting drilling permits and is in consultation with FN Groups

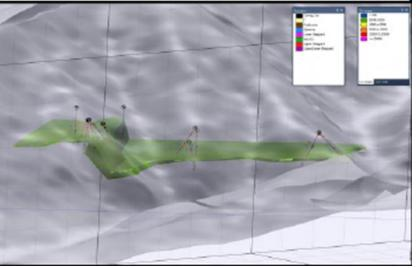
Micromine model of drilling showing vertical fault and east side down

#### **Robocop Historical Drilling**



- \*Historical drilling has yielded up to 1.04%
   Cu, 0.148% Co over 2.0 m (2.9% CuEq)
- Geological modelling using data from 15 historic drill holes and 325 samples returning Cu, Co, Ag, Au
- Seems to indicate significant offsets with west side down in the target Sheppard (Roo) Horizon – can be seen across the property
- A total of 15 drillholes in the 3 areas over 1.1 km strike length between 1990 and 2008 have yielded several intersections of near surface Cu-Co-Ag mineralization
- \*Grades of up to 0.134% Co, 1.19% Cu and 33.8 g/t Ag over 1.23 m core length in hole R-1990-5 and 0.14% Co, 0.9% Cu and 2.7 g/t Ag over 3.1 m core length in hole R-1990-6 (Thomson, 1990), along with an intersection of 0.18% Co, 0.28% Cu, 4.1 g/t Ag over 1 m core length in hole R-2008-02 (Pighin, 2009)





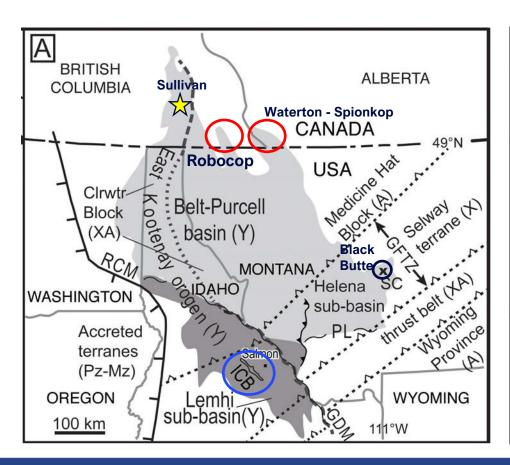


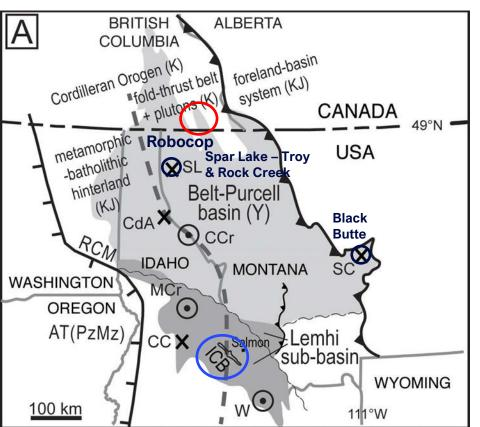


#### Robocop Geology: Belt – Purcell Group Proterozoic Basin



- Sediment Hosted Copper-Cobalt-Silver in Upper Purcell Proterozoic Rocks edge of the basin
- Similar age (1,380 to 1,450 Ma) rocks and mineralization to Idaho Cobalt Belt (ICB) Sediment hosted Cu-Co-Ag+/-Au

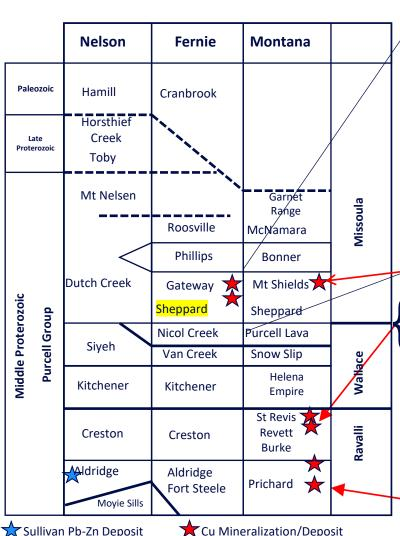




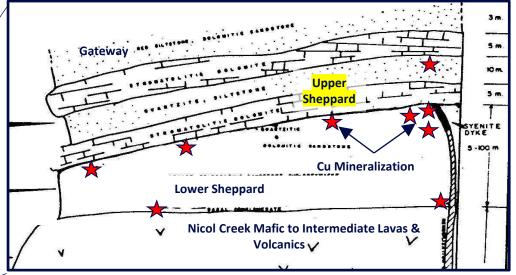
#### Geology (Stratigraphy) & Deposits in Belt - Purcell Group








#### Robocop Stratigraphy



Structural & **Stratigraphic** Controlled Sediment Hosted Cu-Co-Ag

tervois ICP Project, ID = M&I of 50 Mill lbs Co, 80 Mill lbs Cu, 89,000 oz Au @ 0.44% Co, 0.69% Cu, 0.53 g/t Au & Inf Resources of 12 Mill lbs Co, 15 Mill lbs Cu & 23,000 oz Au @ 0.35% Co, 0.44% Cu, 0.45 g/t Au<sup>5</sup> Troy, Mt = 633,000 tons Cu, 146 Moz Ag @ 0.56% Cu & 1.32 oz/t Ag - Production and M&I Resources 1,2 Rock Creek, Mt = Inferred Resource 1 Million tons Cu, 230 Moz Ag @ 0.72% Cu & 1.67 oz/t Ag <sup>3</sup>  $\blacksquare$  Montanore, Mt = Inferred Resource of 759,400 tons Cu @ 0.7% and 183 Moz Ag at 1.6 oz/t Ag  $^3$ 



Black Butte, Mt = M&I Resources of 588,000tons Cu, 17,800t Co, 7 Moz Ag @ 3.41% Cu, 0.1% Co 0.44 oz/t Ag & Inf Resources of 70,000 tons Cu, 2,450 tons Co, 1 Moz Ag@ 2.81% Cu, 0.1% Co, 0.44 oz/t Ag4

4. Winckers et al., 2013, "Updated technical report and preliminary economic assessment for the Black Butte Copper Project'

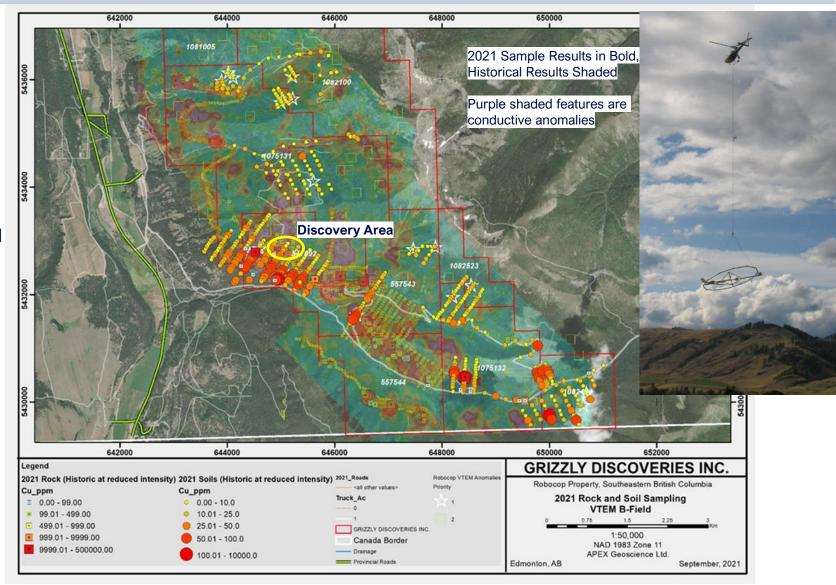
<sup>1.</sup> Troy produced 216,000 tons of Cu and 53 Moz Ag 1981-93, 2005-2014. Measured & Indicated Resources remain in place of 417,000 tons Cu & 93 Moz Ag (Revett Minerals, 2011). 2. SRK, 2005 Independent Technical Report on the Rock Creek Cu-Ag Project, Montana

<sup>3.</sup> Hecla Mining Company, 2021. Montanore Inferred Mineral Resource of 759,420 tons of Cu (0.7%), 183 Moz Ag @1.6 oz/t (www.hecla-mining.com)

#### **Robocop Property – 2021 – 2022 Exploration**



- \*Trench results 2.67% Cu, 0.48% Co in grab samples and 1.93 % Cu, 0.06% Co over 6m in channel samples
- \*Historical drilling has yielded 1.04% Cu,
   0.148% Co over 2.0m (2.9% CuEq)
- Geological modelling using data from 15 historic drill holes and 325 samples returning Cu, Co, Ag, Au – historical drilling predated geophysics – has not really tested geophysical anomalies
- 2021 work program to include:
  - 400 line km VTEM airborne survey Completed
  - Phase 1 Soil sampling program focussed on VTEM anomalies Completed
  - 3. Ground EM Survey **To Be Completed Fall 2022**
- 1. 1,000 2,000 m diamond drill program – in application – To Be Completed Fall 2022 or Spring 2023

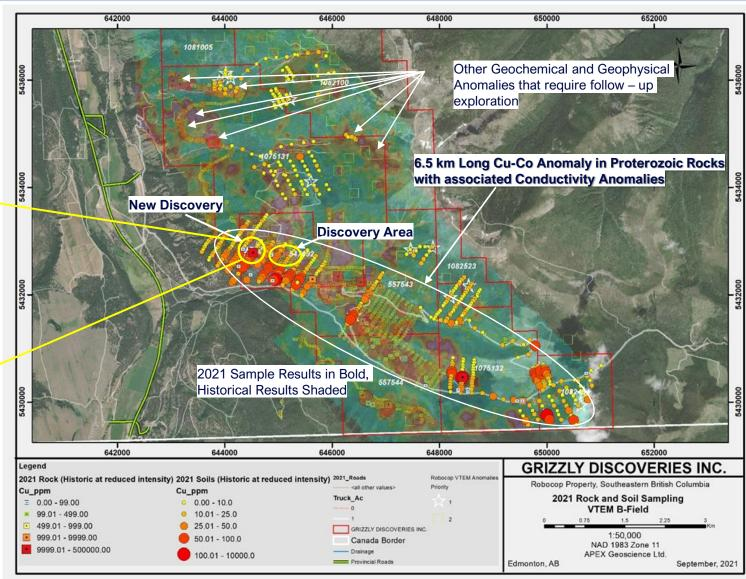


### **Robocop Property – 2021-2022 Exploration**







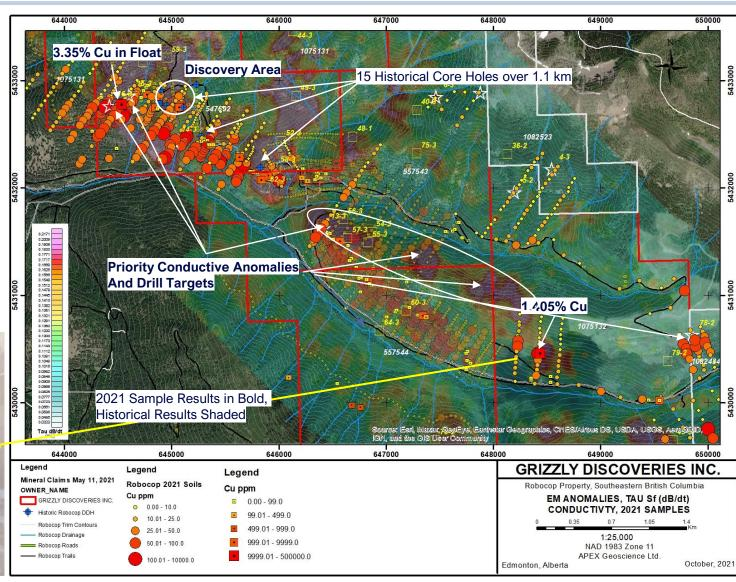


### Robocop Property – 2021-2022 Exploration



- New Rock Grab Samples with up to 3.35% and 1.405% Cu down slope from Priority Geophysical Anomalies
- Focused soil sampling down slope from Priority Geophysical Anomalies has expanded Phillipps Creek Anomaly to 6.5 km in strike length – with new zones spatially associated with EM anomalies
- Existing drilling (15 holes) has only examined 3 locations over a strike length of 1.1 km and was conducted with no geophysics to guide the drilling



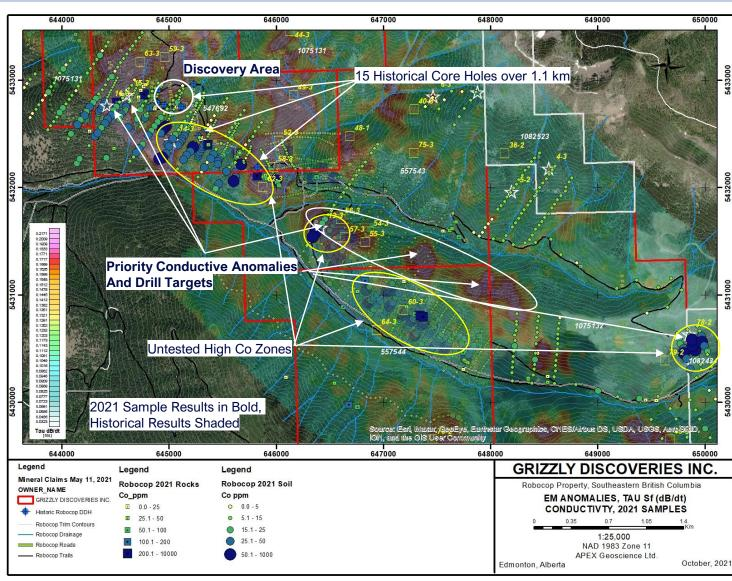


#### **Robocop Property – 2022 Exploration**



- A number of strong untested Cu-Co geochemical anomalies associated with EM anomalies potentially indicative of increased concentrations of sulphide mineralization
- Application PENDING drilling of 20 holes (10 in year 1) and in the midst of Native Consultation with Tobacco Plains FN
- Considering conducting follow-up ground geophysical surveys including but not limited to one or more of Loupe EM, TDEM Loop and/or IP surveys to provide a better focus for drill targeting of possible sulphide zones





#### **Use of Proceeds for Exploration 2022 - 2023**



#### Robocop

- A number of strong untested Cu-Co geochemical anomalies associated with EM anomalies potentially indicative of increased concentrations of sulphide mineralization
- Considering conducting follow-up ground geophysical surveys including but not limited to one or more of HLEM, TDEM Loop and/or IP surveys to provide a better focus for drill targeting of possible sulphide zones = \$50,000
- Application for drilling of 20 holes (10 in year 1) was submitted to BC Government in July, 2021; 2,000 m drill program = CDN\$500,000

#### Greenwood

- Completed drilling at Motherlode (Skarn Au-Ag-Cu-Pb-Zn) and Dayton (Au-Cu Porphyry); 3,100 m drill program = CDN\$800,000
- Additional field work and ground geophysical surveys at Midway and Ket 28 along with a number of other showings; work to be conducted by GZD and joint venture partners on the order of CDN\$500.000
- Drilling being planned for 2023 for Sappho, Midway, Copper Mountain and Imperial – 5,000 to 7,000 m. CDN\$1.25 to 1.75 million



